











Conferenza

LE AREE COSTIERE E LA SFIDA DEI CAMBIAMENTI CLIMATICI

PORTI VERDI, AREE URBANE, GESTIONE E ADATTAMENTO DEI LITORALI PER UNA CRESCITA BLU SOSTENIBILE

Coastal adaptation plans according to the ICZM Protocol for the Mediterranean Daria Povh Škugor, PAP/RAC

26/10/2021 Sala Reclaim Expo

ECOMONDO Edition 2021 (26-29 settembre) Rimini Fiere https://www.ecomondo.com

Introducing PAP/RAC of UNEP MAP environment programme



UN®





· UNEP/MAP and the Regional Activity Centres

SOED, 2020

Priority Actions Programme Regional Activity Centre

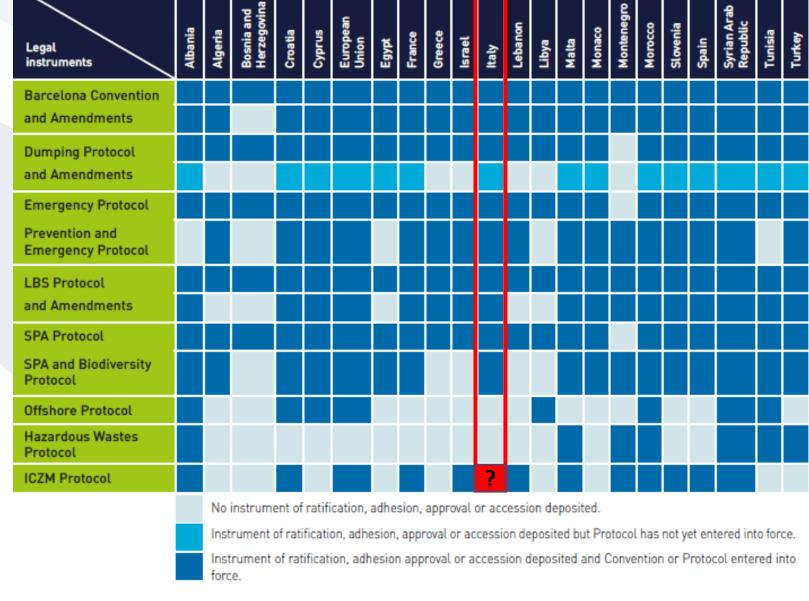
Established in 1977, as one of 7 Regional Activity Centres of the Mediterranean Action Plan (MAP)

MAP is one of 18 regional seas of UNEP

Today's key mission of PAP/RAC is assistance to countries to implement the ICZM Protocol

Barcelona Convention -

for the Protection of the Mediterranean Sea Against Pollution



Ratification of Barcelona Convention and Protocols by the individual Contracting Parties, December 2019









ICZM Protocol

Key facts:

- unique legal instrument internationally
- first, and a model for other regional seas
- ratified by 11 Mediterranean countries and the EU

Article 5. Objectives of ICZM

- preserve coastal zones for the benefit of future generations
- ensure that the environment and landscapes are in harmony with economic, social and cultural development
- preserve integrity of coastal ecosystems and landscapes
- prevent and/or reduce the effects of natural hazards
- achieve coherence between public and private initiatives, and all decisions at the national, regional and local levels



Article 8. Protection and sustainable use of the CZ

- 100m coastal setback zone where construction is not allowed
- avoid linear coastal development including creation of new transport infrastructure
- preserve coastal ecosystems and landscapes





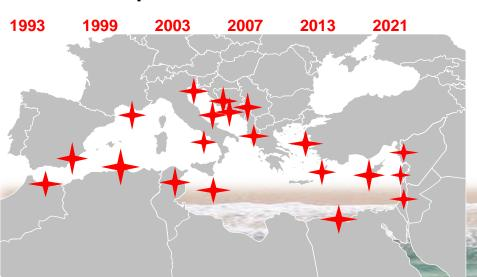


ICZM Protocol

Article 18: NATIONAL COASTAL STRATEGIES, PLANS AND PROGRAMMES

.. Each Party shall further strengthen or formulate a **national strategy for integrated coastal zone management** and **coastal implementation plans and programmes** ... which may be self-standing or integrated in other plans and programmes, shall specify the orientations of the national strategy and implement it at an appropriate territorial level ...

CAMPs implemented since 1989



 First Coastal Plan according the ICZM Protocol developed 2014-2015 and adopted in 2016.





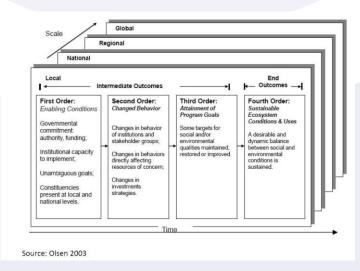
- Mediterranean Climate Change Adaptation Award, received at ECCA Lisabon 2019, in competition of 28 projects from 9 countries
- Since than 3 more plans have been finalized and adopted in Croatia, and 8 more have been lauched this year around Mediterranean.

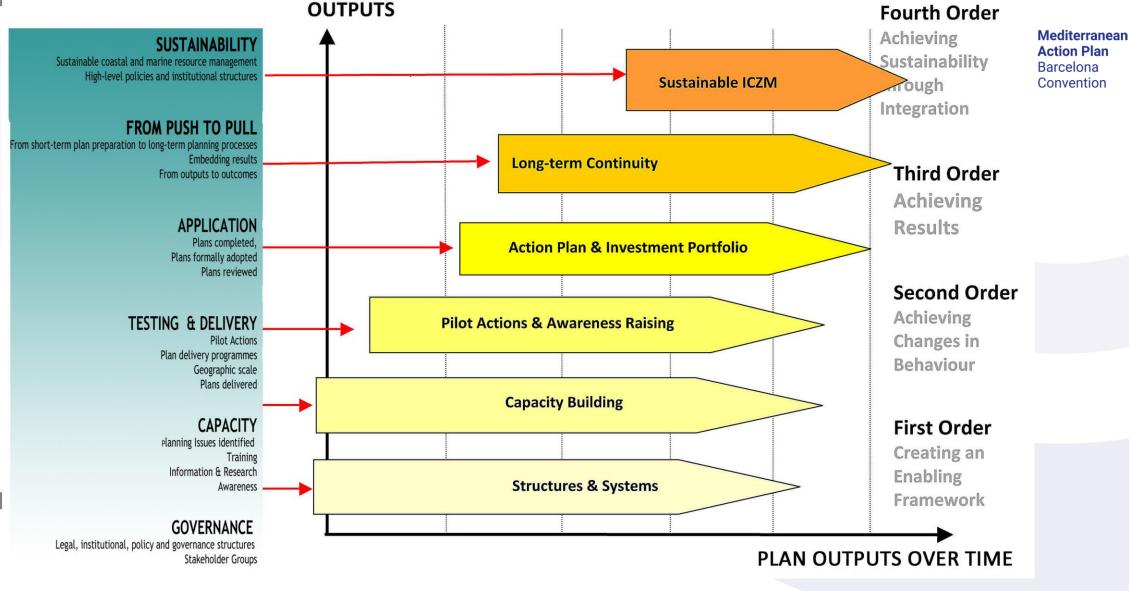






- First and the most important factor of success is ACTUAL IMPLEMENTATION OF THE PLAN!
- The most important objective to achieve during the plan preparation –
- TO CREATE FAVOURABLE ENVIRONMENT FOR THE IMPLEMENTATION OF THE PLAN
- Identifying key actors for implementation and involve them from the very beginning
- Creating ownership
 - Defining clear, precise goals and secure their wide adoption
 - Securing quality through integrated approach
 - Securing resources
- Embedding the plan into the governance system





Source: PAP/RAC, B. Shipman, adapted from S. Olsen

PAP/RAC



LE AREE COSTIERE E LA SIFDA DEI CAMBIAMENTI CLIMATICI -

PORTI VERDI, AREE URBANE, GESTIONE E ADATTAMENTO DEI LITORALI PER UNA CRESCITA BLU SOSTENIBILE 26/10/2021



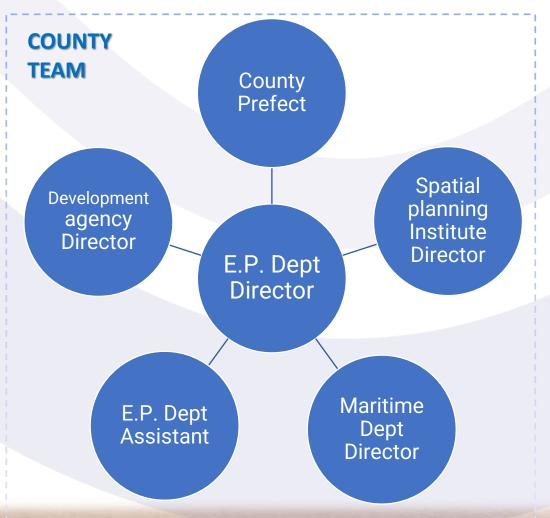




Embedding the plan into the governance system Ingredients of the governance are institutions, legal and regulatory instruments, as well as enforcement mechanisms; scientific expertise and technological tools and methods, information/education, consultation and participation process.

STEERING COMMITTEE MEMBERS:

- Director of Coastal and marine Dept (MoE)
- Director of the Dept for climate (MoE)
- Director of the Dept for spatial planning, (MCSP)
- Croatian Waters, Director of the planning Dept.
 - Prefect of the ŠK County
 - Director of the Dept for EP and municipal aff.
 - Director of the Dept for maritime affairs, transport, insular and regional development
 - Regional Development Agency
 - Mayors of 3 cities
 - NGO Island's assembly





LE AREE COSTIERE E LA SIFDA DEI CAMBIAMENTI CLIMATICI -





MEASURES: MANAGEMENT - GOVERNANCE

NATIONAL COMMITTEE FOR INTEGRATED COASTAL AND MARINE MANAGEMENT

COUNTY COMMITTEE FOR INTEGRATED COASTAL AND MARINE MANAGEMENT:

COORDINATOR: COUNTY PREFECT

SECRETARY: ADMINISTRATIVE DEPARTMENT FOR ENVIRONMENTAL PROTECTION AND

MUNICIPAL AFFAIRS

MEMBERS:

ADMINISTRATIVE DEPARTMENT FOR MARITIME AFFAIRS, TRANSPORT.

INSULAR AND REGIONAL DEVELOPMENT

ADMINISTRATIVE DEPARTMENT FOR ECONOMY

INSTITUTE FOR SPATIAL DEVELOPMENT

REGIONAL DEVELOPMENT AGENCY

PUBLIC INSTITUTION "NATURE"

PORT AUTHORITY

INSTITUTE FOR PUBLIC HEALTH

COUNTY PROTECTION AND RESCUE OFFICE OF THE NATIONAL PROTECTION AND

RESCUE DIRECTORATE

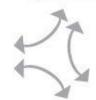
FIREFIGHTING ASSOCIATION

"WATER SUPPLY AND WASTE WATER SERVICE, ŠIBENIK"

"CROATIAN WATERS"

ADVISORY BOARD

FOR INTEGRATED COASTAL AND MARINE MANAGEMENT



ADMINISTRATIVE **COMMITTEE:**

CITIES AND MUNICIPALITIES











Creating favourable environment for the implementation of the plan:

Embedding the plan into the governance system

Ingredients of the governance are institutions, **legal** and regulatory instruments, as well as enforcement mechanisms; scientific expertise and technological tools and methods, information/education, consultation and participation process.

ICZM Protocol, Article 18

.. coastal implementation plans and programmes ... which may be self-standing or integrated in other plans and programmes, ...

The spatial plan of the SKC

recognizes coastal zone and islands as the area of special values and features, and as such it proposes as mandatory continuous monitoring and proposing measures for its improvement.



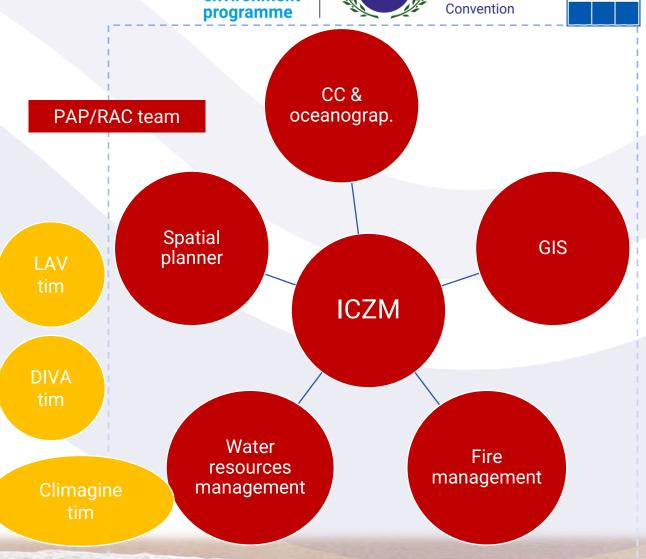




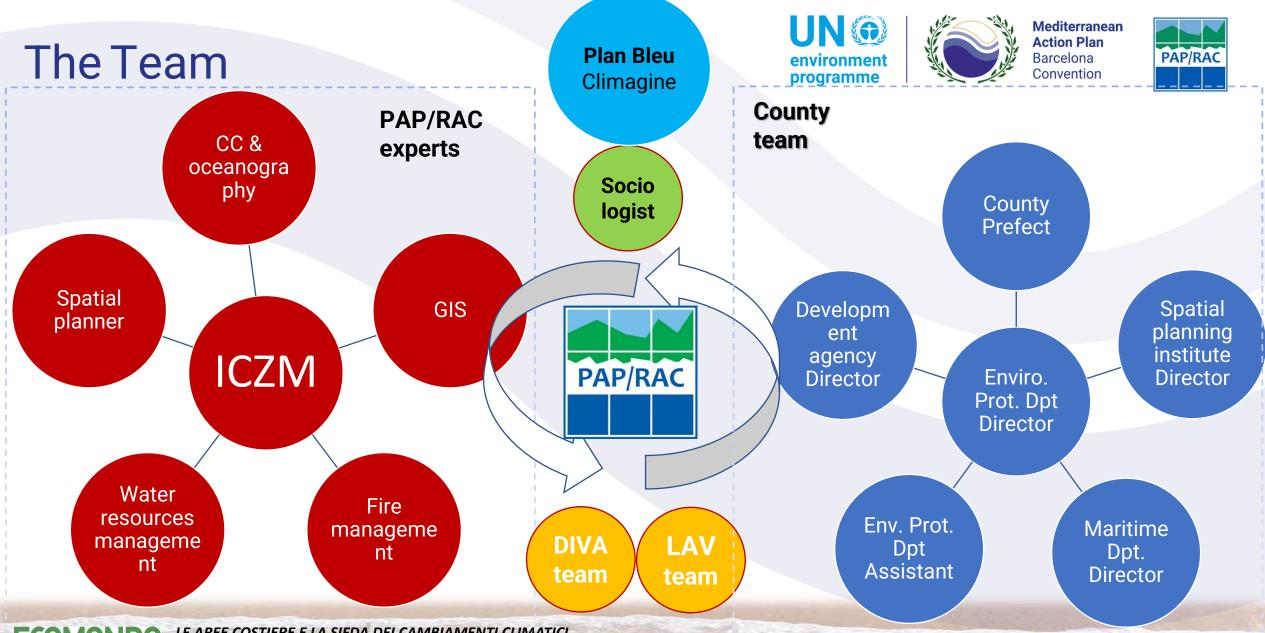
Creating favourable environment for the implementation of the plan:

Embedding the plan into the governance system

Ingredients of the governance are institutions, legal and regulatory instruments, as well as enforcement mechanisms; scientific expertise and technological tools and methods, information/education, consultation and participation process.







HE GREEN TECHNOLOGY

LE AREE COSTIERE E LA SIFDA DEI CAMBIAMENTI CLIMATICI -

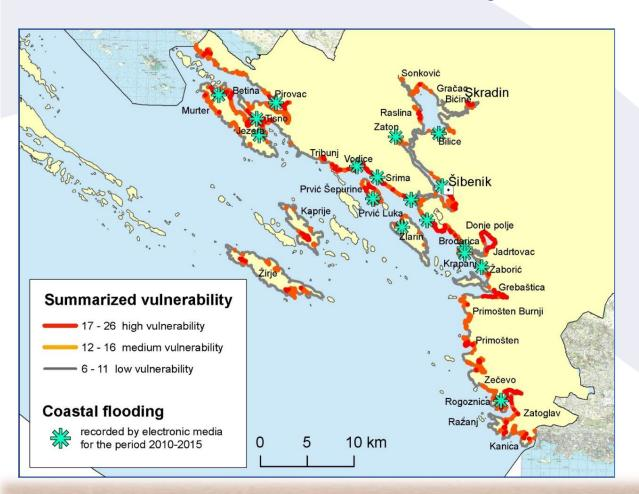
PORTI VERDI, AREE URBANE, GESTIONE E ADATTAMENTO DEI LITORALI PER UNA CRESCITA BLU SOSTENIBILE 26/10/2021





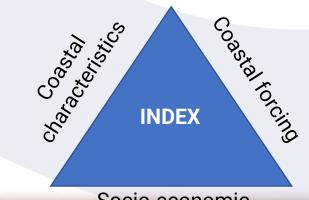


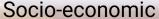
Cumulative vulnerability



Sum of subindexes	Cumm. vulnerability	Length (%)
17-26	high	79,68 km (17 %)
12-16	medium	134,55 km (28 %)
6-11	low	264,62 km (55 %)
Total (mainland, estuary, inhabited isl.)		478,85 km

Selected method: Vulnerability index, developed by S. McLaughlin, J.A.G. Cooper, 2010













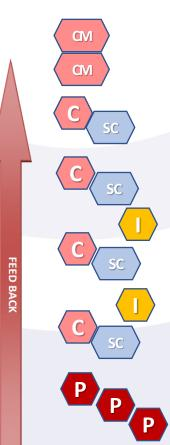


Creating favourable environment for the implementation of the plan:

Embedding the plan into the governance system

Ingredients of the governance are institutions, legal and regulatory instruments, as well as enforcement mechanisms; scientific expertise and technological tools and methods, information/education, consultation and participation process.







LE AREE COSTIERE E LA SIFDA DEI CAMBIAMENTI CLIMATICI -

PORTI VERDI, AREE URBANE, GESTIONE E ADATTAMENTO DEI LITORALI PER UNA CRESCITA BLU SOSTENIBILE 26/10/2021

C Climagine CM Coordination meeting Steering committee

Presentation

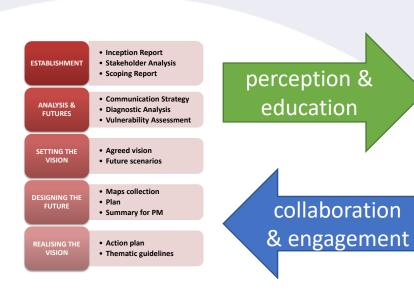


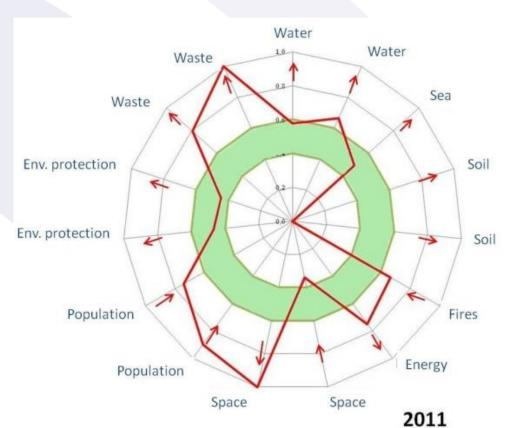




Climagine – participative process

Translating global into local





Governance is made of relations among institutions, processes and customs which define how the power is implemented, ways of taking decisions on subjects of public as well as private interest, and the ways how citizens and other actors give their votes.

http://iog.ca/blog/defining-governance

COMBINING EXPERT AND LOCAL KNOWLEDGE IS THE KEY FOR SUCCESS!



LE AREE COSTIERE E LA SIFDA DEI CAMBIAMENTI CLIMATICI -

PORTI VERDI, AREE URBANE, GESTIONE E ADATTAMENTO DEI LITORALI PER UNA CRESCITA BLU SOSTENIBILE 26/10/2021

ICZM PROCESS for...









CONSULT

INFORM

COLLABORATE



Coastal authorities



Coastal plan experts



- interested
- trustfull
- aware
- educated
- motivated

= COMMITMENT & ENGAGEMENT



LE AREE COSTIERE E LA SIFDA DEI CAMBIAMENTI CLIMATICI -

PORTI VERDI, AREE URBANE, GESTIONE E ADATTAMENTO DEI LITORALI PER UNA CRESCITA BLU SOSTENIBILE 26/10/2021

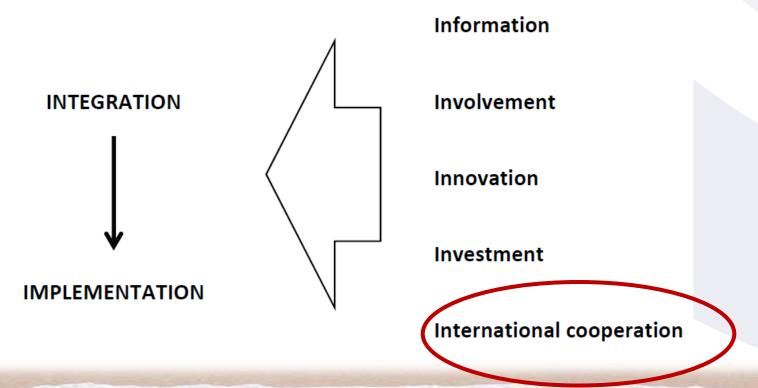






Governance for coastal sustainability

The seven I's





Governance is a task that exceeds the management structures of a country and requires wide social partnership to be successful!

PAP/RAC, 2020. Govennance handbook



Usefull resources:

www.adriadapt.eu







- očuvanje posidonije za zaštitu od udara valova i za borbu protiv klimatskih promjena
- 2. orijentacija prema toploljubnim vrstama u akvakulturi
- umjetni grebeni za zaštitu od valova i unapređenje staništa
- 4. prostor za organizirano povlačenje

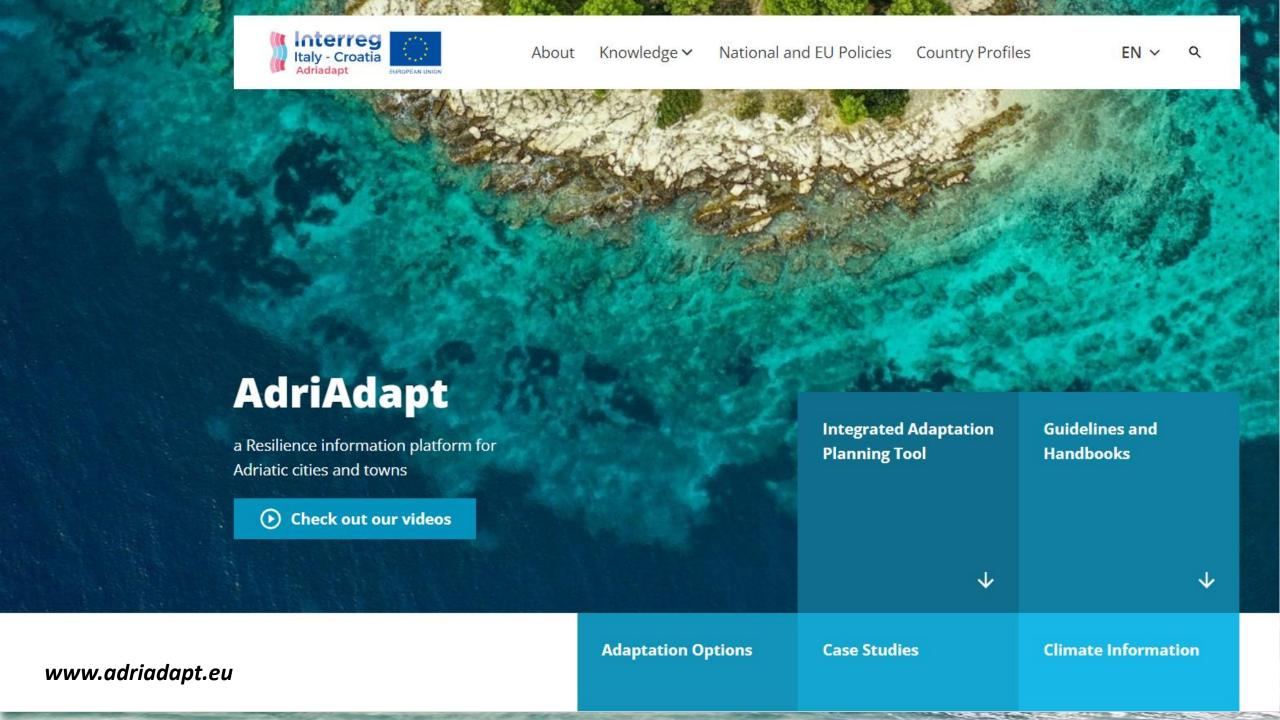
- 5. obalni odmak od minimalno 100m zona sigurnosti i važan resurs
- očuvanje močvara za sigurnost naselja
 alternativna plaža umjesto nasipanja
- 8. zaštita ušća (kontaktna zona, visoka razina raznolikosti)
- 9. podizanje i proširenje obale
- 10. gradnja i učvršćivanje pješčanih dina
- 11. dohrana isključivo pažljivo odabranim materijalom
- sustavi praćenja, prognoziranja i ranog upozoravanja
- 13. pera, valobrani, lukobrani
- 14. ušteda i recikliranje vode
- 15. protupožarni koridori, putovi i prosjeci
- jačanje ekološke poljoprivrede i stočarstva uz korištenje prilagođenih poljoprivrednih kultura
- 17. očuvanje kulturne i prirodne baštine suhih travnjaka
- 18. pojačan nadzor štetnika (poput potkornjaka)
- 19. renaturalizacija vodotoka
- 20. zone retencije i akumulacije
- 21. sustav za rano upozoravanje i upravljanje krizama
- 22. ekološki koridori i pošumljavanje
- 23. granice kompaktnog naselja
- 24. zaštita staništa i monitoring ugroženih vrsta
- 25. pojačana briga o stablima (arborikultura)





LE AREE COSTIERE E LA SIFDA DEI CAMBIAMENTI CLIMATICI -

PORTI VERDI, AREE URBANE, GESTIONE E ADATTAMENTO DEI LITORALI PER UNA CRESCITA BLU SOSTENIBILE 26/10/2021












Usefull resources:

- www.adriadapt.eu
- www.paprac.org
- www.iczmplatform.org
- PAP/RAC, 2021 Handbook on coastal resilience for the Adriatic
- PAP/RAC, 2021. Guidelines for mainstreaming of climate change adaptation into coastal management along Adriatic
- PAP/RAC, 2015. An Integrative Methodological Framework (MF) for coastal, river basin and aquifer management.
 Towards converging management approaches for Mediterranen coastal zones.

Summary for decision makers





GRAZIE PER L'ATTENZIONE

Nome: Daria Povh Škugor

Ente/Società/Università: PAP/RAC

Telefono: +385 21 340478

E-mail: daria.povh@paprac.org

Sito web: www://paprac.org